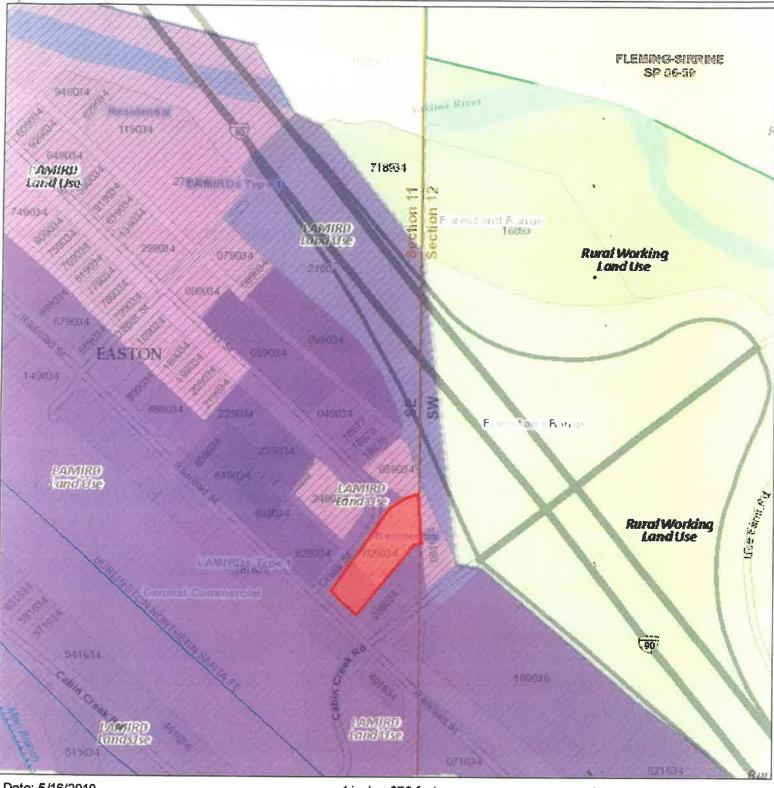
## **EXHIBIT** A

## Tax Parcel No. 029034



Date: 5/16/2019

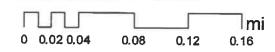
1 inch = 376 feet Relative Scale 1:4,514

Disclaimer:

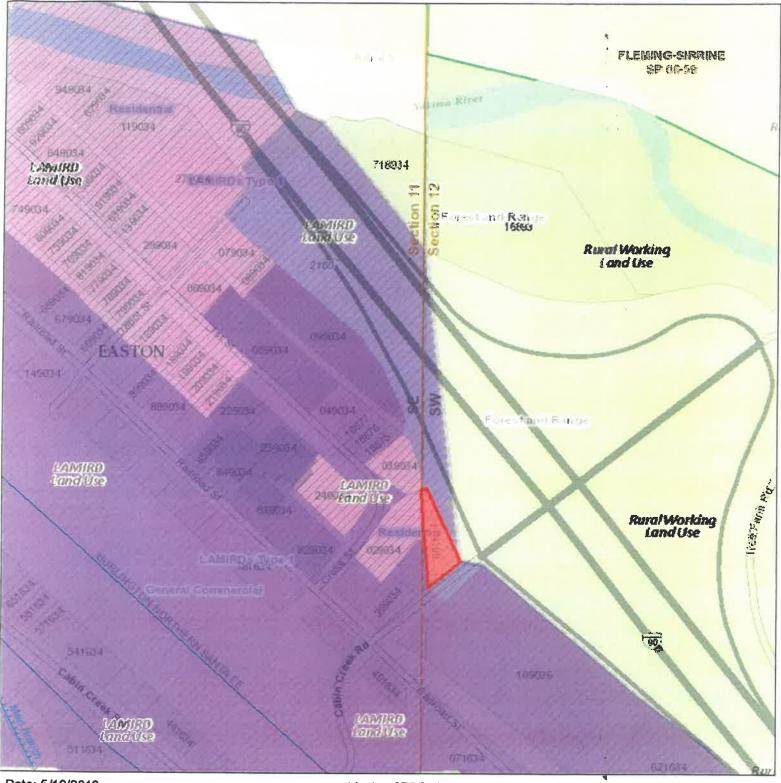
Kittitas County makes every effort to produce and publish the most current and accurate information possible. No warranties, expressed or implied, are provided for the data, its use, or its interpretation. Kittitas County does not guarantee the accuracy of the material contained herein and is not responsible for any use, misuse or representations by others regarding this information or its derivatives.







## Tax Parcel No. 061634



Date: 5/16/2019

1 inch = 376 feet Relative Scale 1:4,514

## Disclaimer:

Kittitas County makes every effort to produce and publish the most current and accurate information possible. No warranties, expressed or implied, are provided for the data, its use, or its interpretation. Kittitas County does not guarantee the accuracy of the material contained herein and is not responsible for any use, misuse or representations by others regarding this information or its derivatives.





